### Starkey Island

Summary: A pursuit race from BLSC to Starkey Island and back again

Approx. Length: 4.5 nautical miles by rhumb line

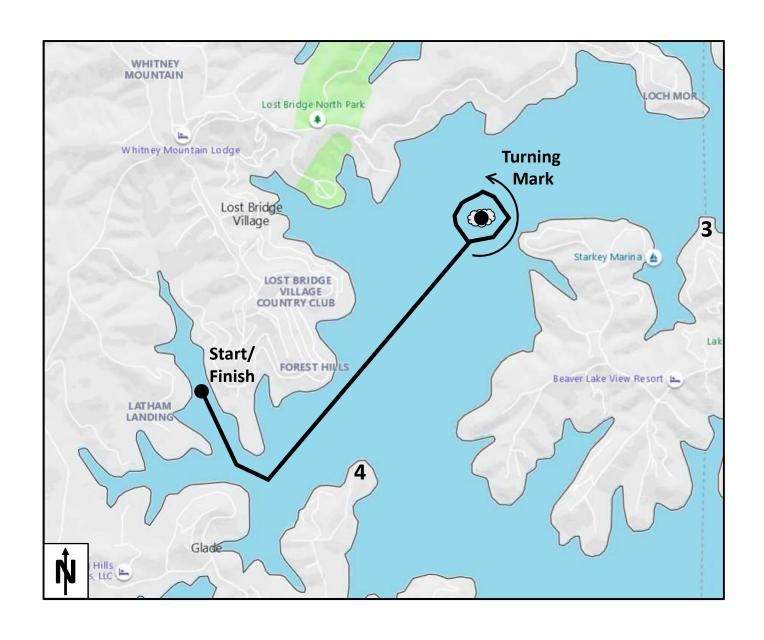
Start/Finish Line: A line from the corner of dock 5 to the no wake buoy

Turning Mark: Starkey Island

Port Rounding (Keep island to port side of boat)

Starting Sequence: Staggered start times based on PHRF ratings

Winner: First across the Finish Line (Line Honors)



### Starkey Marina

Summary: A pursuit race from BLSC to Starkey Marina and back again

Approx. Length: 6.5 nautical miles by rhumb line

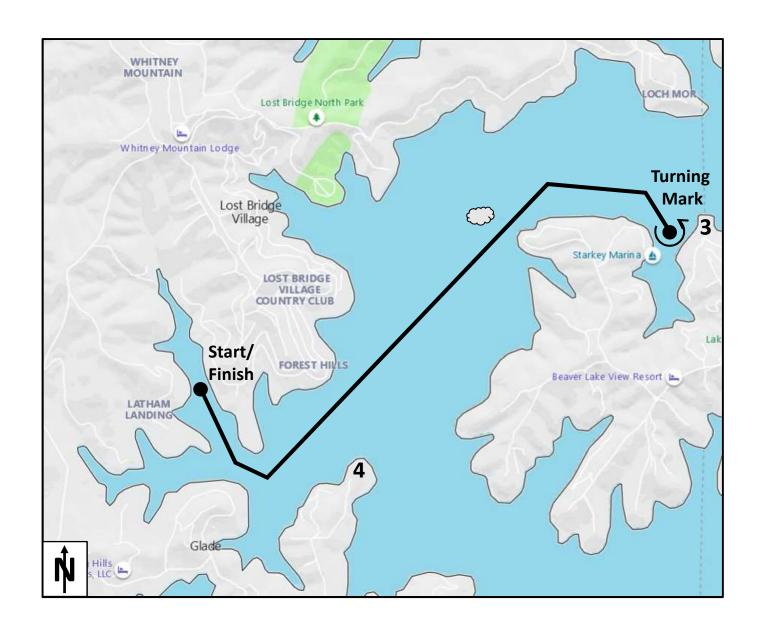
Start/Finish Line: A line from the corner of dock 5 to the no wake buoy

Turning Mark: The centermost no wake buoy at the entrance to Starkey Marina

Port Rounding (Keep buoy to port side of boat)

Starting Sequence: Staggered start times based on PHRF ratings

Winner: First across the Finish Line (Line Honors)



### Dam Site Island

Summary: A pursuit race from BLSC to Lost Bridge North Marina and back again

Approx. Length: 8.2 nautical miles by rhumb line

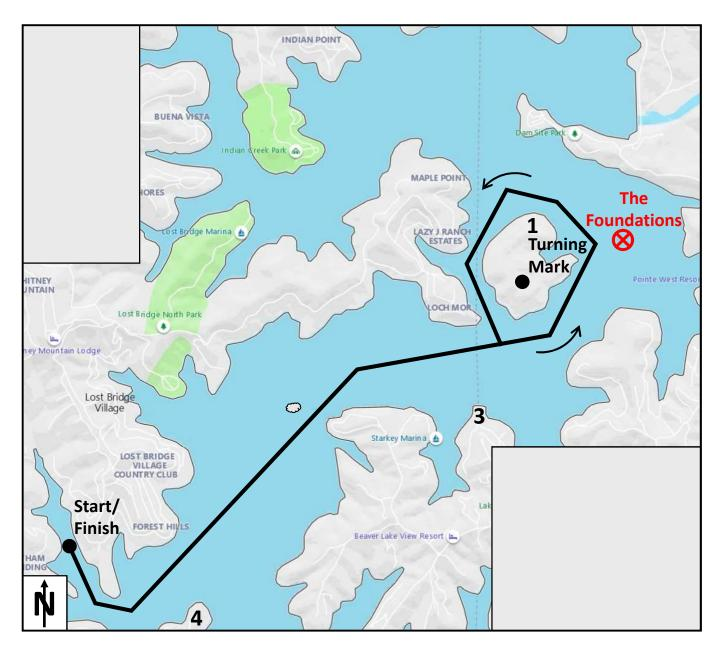
Start/Finish Line: A line from the corner of dock 5 to the no wake buoy

Turning Mark: Dam Site Island

Port Rounding (Keep buoy to port side of boat)

Starting Sequence: Staggered start times based on PHRF ratings

Winner: First across the Finish Line (Line Honors)



### The Dam

Summary: A pursuit race from BLSC to the Dam and back again

Approx. Length: 12 nautical miles by rhumb line

Start/Finish Line: A line from the corner of dock 5 to the no wake buoy

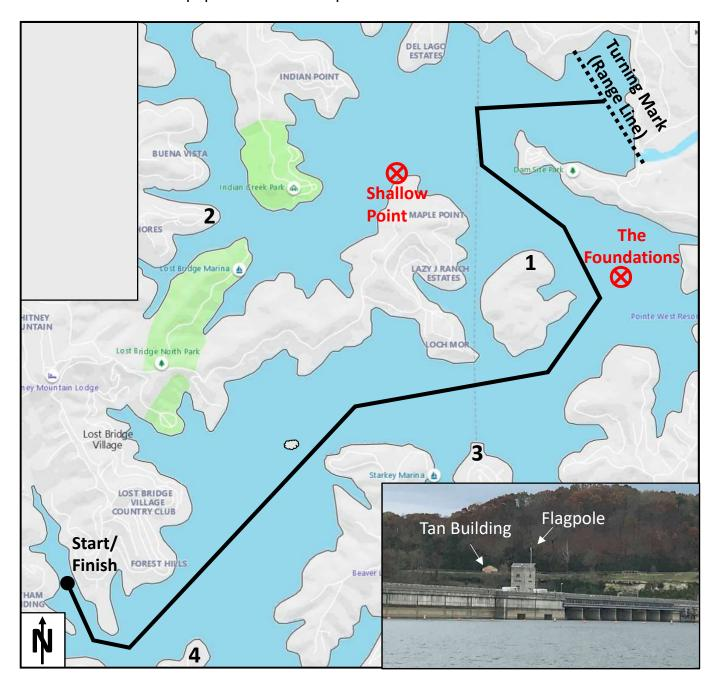
Turning Mark: A range line taken where the flagpole on the dam lines up with the tan

building on the south bluff behind it.

Starting Sequence: Staggered start times based on PHRF ratings Winner: First across the Finish Line (Line Honors)
Rules: See Racing Instructions and Notice of Race

A boat must cross the range line with any part of her hull, or crew or

equipment in normal position



### Lost Bridge North Marina

Summary: A pursuit race from BLSC to Lost Bridge North Marina and back again

Approx. Length: 13.5 nautical miles by rhumb line

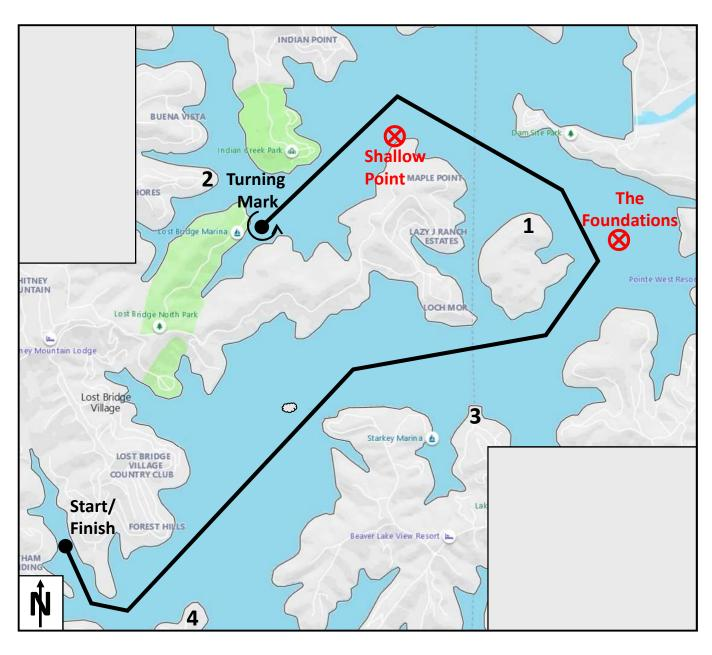
Start/Finish Line: A line from the corner of dock 5 to the no wake buoy

Turning Mark: The big, fixed, can buoy at the entrance to Lost Bridge North Marina

Port Rounding (Keep buoy to port side of boat)

Starting Sequence: Staggered start times based on PHRF ratings

Winner: First across the Finish Line (Line Honors)



### Point 5

Summary: A pursuit race from BLSC to Point 5 and back again

Approx. Length: 5.6 nautical miles by rhumb line

Start/Finish Line: A line from the corner of dock 5 to the no wake buoy

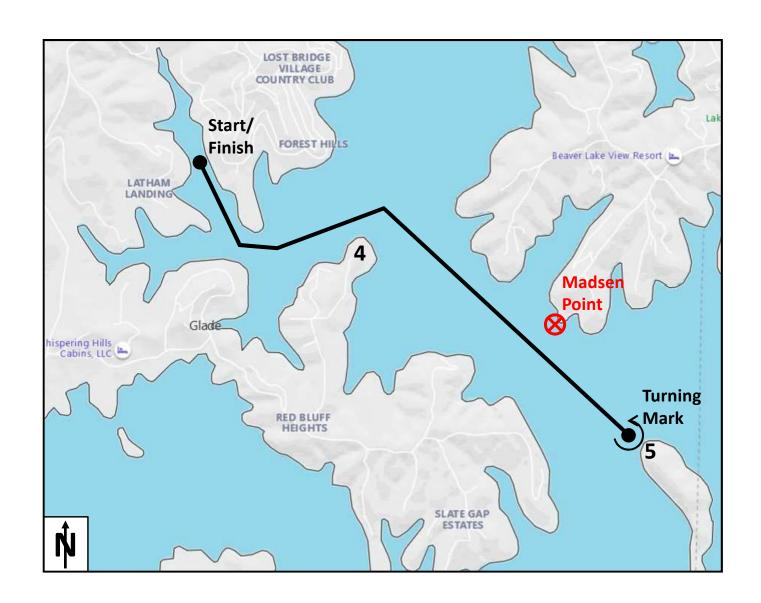
Turning Mark: A Racing Buoy dropped near Point 5,

If No Buoy, be within 100 yards of the Point 5 sign

Port Rounding (Keep buoy to port side of boat)

Starting Sequence: Staggered start times based on PHRF ratings

Winner: First across the Finish Line (Line Honors)



### Slate Gap Island

Summary: A pursuit race from BLSC to Slate Gap Island and back again

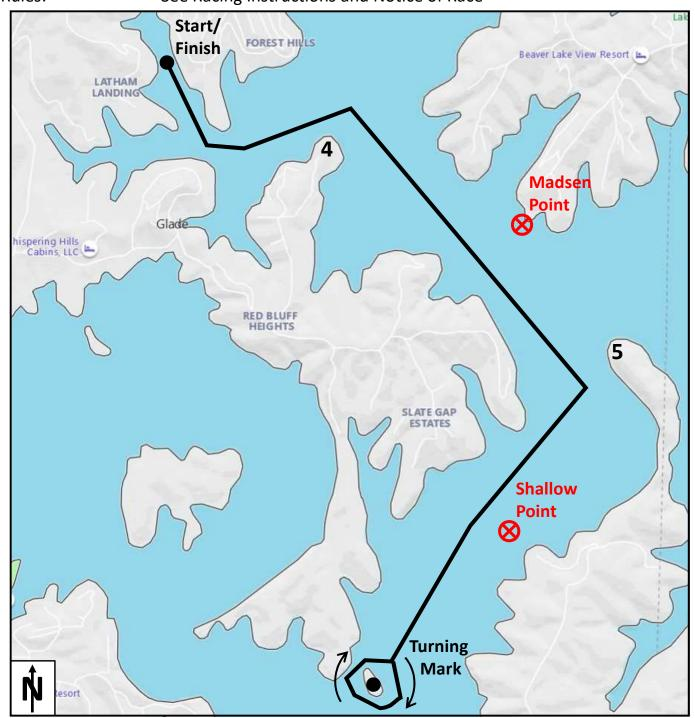
Approx. Length: 9.5 nautical miles by rhumb line

Start/Finish Line: A line from the corner of dock 5 to the no wake buoy

Turning Mark: Slate Gap Island; **Starboard** Rounding (Keep island to starboard side of

boat) unless otherwise declared

Starting Sequence: Staggered start times based on PHRF ratings
Winner: First across the Finish Line (Line Honors)
Rules: See Racing Instructions and Notice of Race



### Rocky Branch Marina

Summary: A pursuit race from BLSC to Rocky Branch Marina and back again

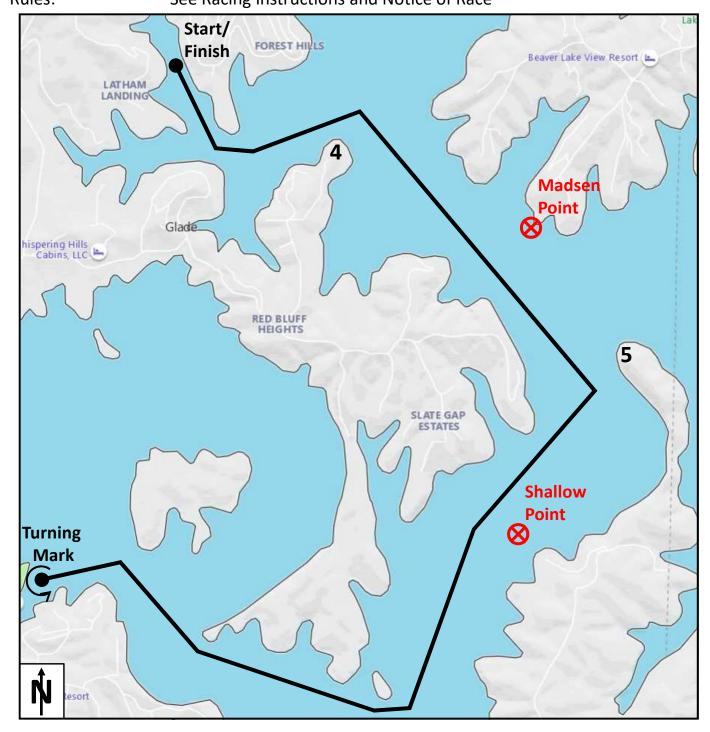
Approx. Length: 13 nautical miles by rhumb line

Start/Finish Line: A line from the corner of dock 5 to the no wake buoy

Turning Mark: The centermost no wake buoy at the entrance to Rocky Branch Marina

Port Rounding (Keep buoy to port side of boat)

Starting Sequence: Staggered start times based on PHRF ratings
Winner: First across the Finish Line (Line Honors)
Rules: See Racing Instructions and Notice of Race



### Highway 12 Bridge

A pursuit race from BLSC to Highway 12 Bridge and back again Summary:

29.5 nautical miles by rhumb line Approx. Length:

A line from the corner of dock 5 to the no wake buoy Start/Finish Line:

Be within 100 yards of the centermost buoy at the Highway 12 Bridge

Turning Mark:

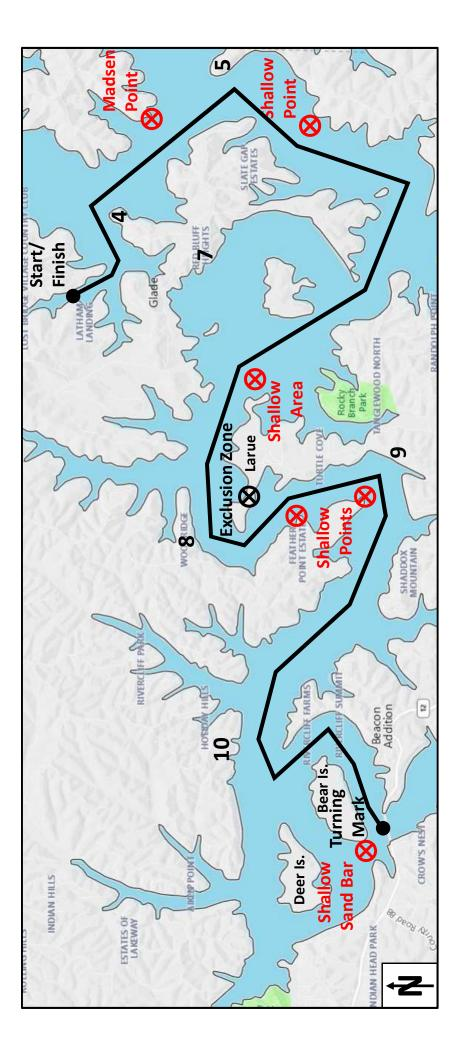
Port Rounding (Keep buoy to port side of boat)

Staggered start times based on PHRF ratings Starting Sequence:

First across the Finish Line (Line Honors)

Winner: **Rules:** 

Exclusion Zone: the channel between Larue Island and Larue Peninsula See Racing Instructions and Notice of Race



### Prairie Creek Marina

A pursuit race from BLSC to Prairie Creek Marina and back again Summary:

30.5 nautical miles by rhumb line Approx. Length:

A line from the corner of dock 5 to the no wake buoy Start/Finish Line:

The centermost no wake buoy at the entrance to Prairie Creek Marina Turning Mark:

Port Rounding (Keep buoy to port side of boat)

Staggered start times based on PHRF ratings Starting Sequence:

First across the Finish Line (Line Honors)

Winner: **Rules:** 

Exclusion Zone: the channel between Larue Island and Larue Peninsula See Racing Instructions and Notice of Race

